
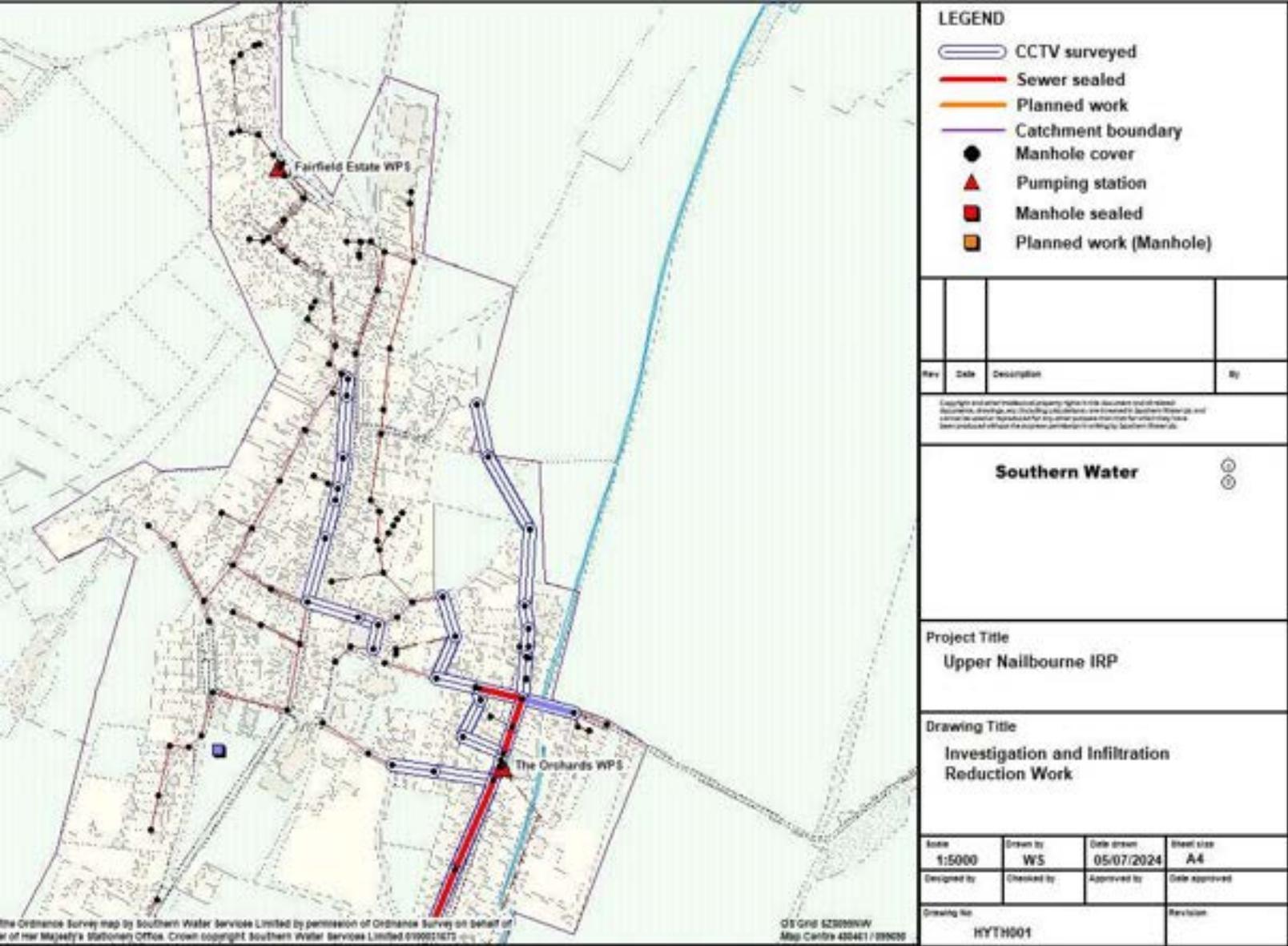


Upper Nailbourne Valley Infiltration Plan

Appendix A – Status of Planned Actions July 2024



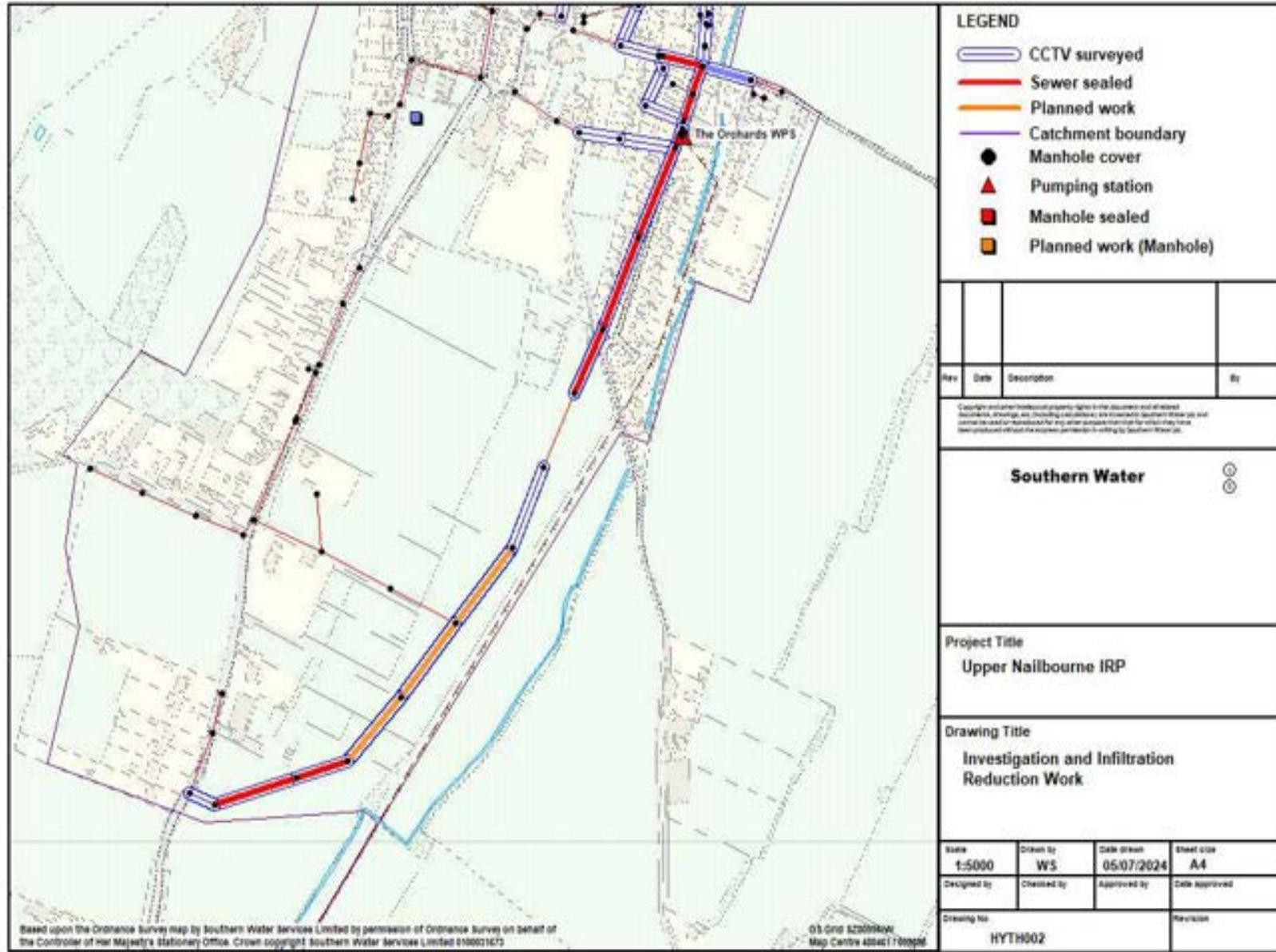
Reference Plan



Action	Km
Length Surveyed	21.5km
Length with no work required	19.6km
Length Sealed	1.04km
Length to be sealed	0.86km
Manholes sealed	0
Manholes to be sealed	0



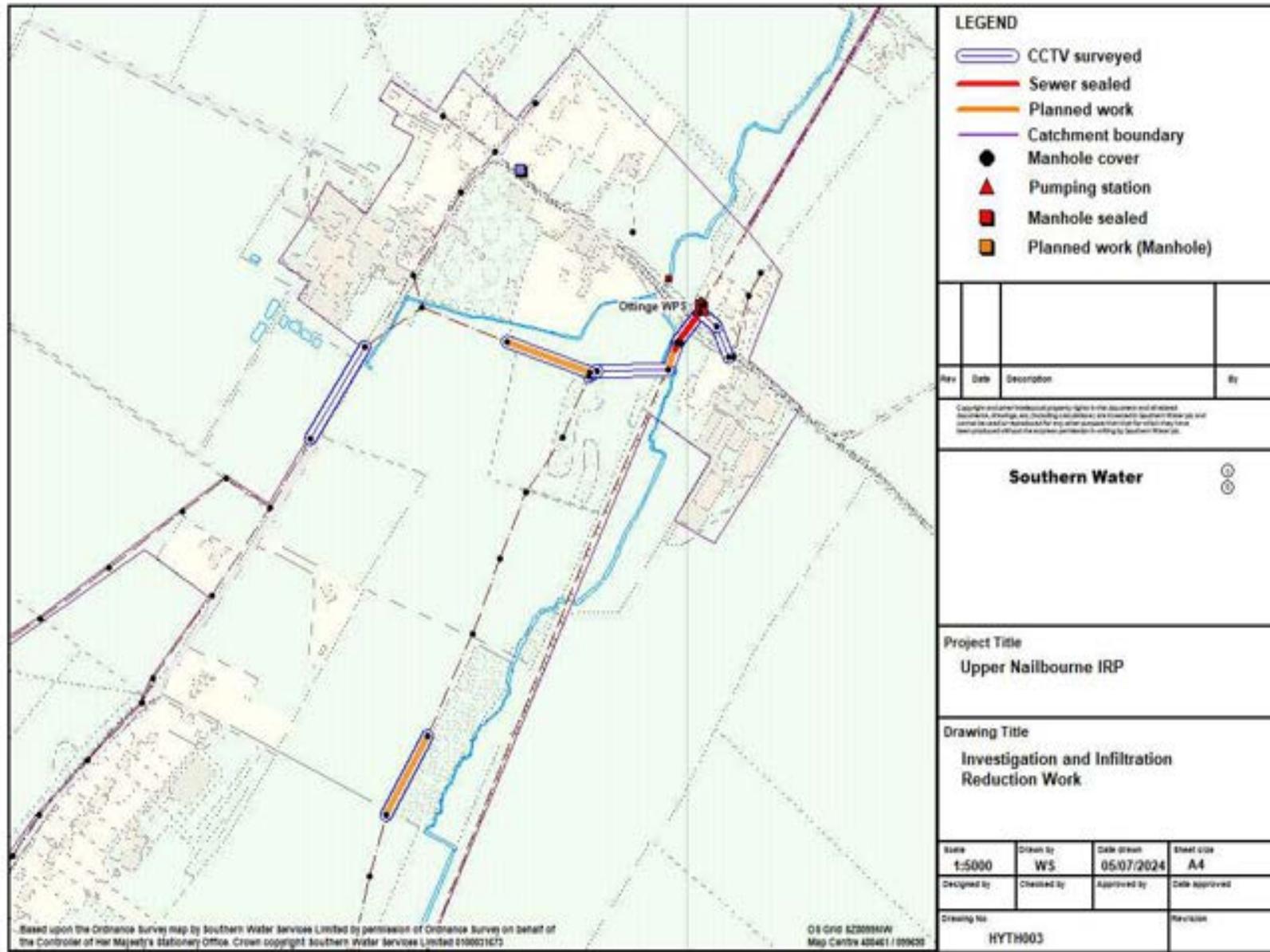
Detailed plan 2



Note – sewers shown as surveyed by cctv or electroscan with no corresponding sealing work have been determined to not require rehabilitation.



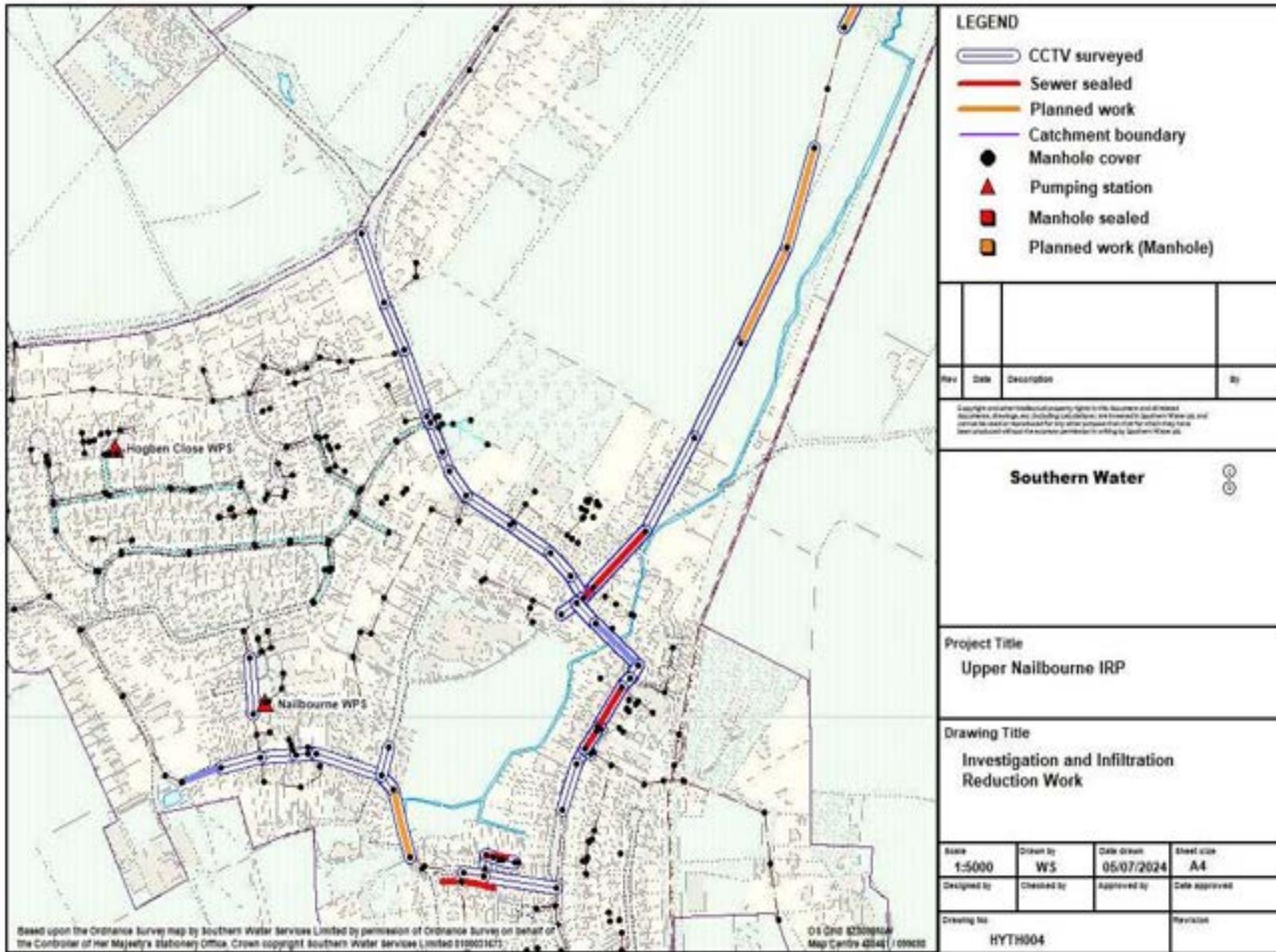
Detailed plan 4



Note – sewers shown as surveyed by cctv or electroscan with no corresponding sealing work have been determined to not require rehabilitation.



Detailed plan 5

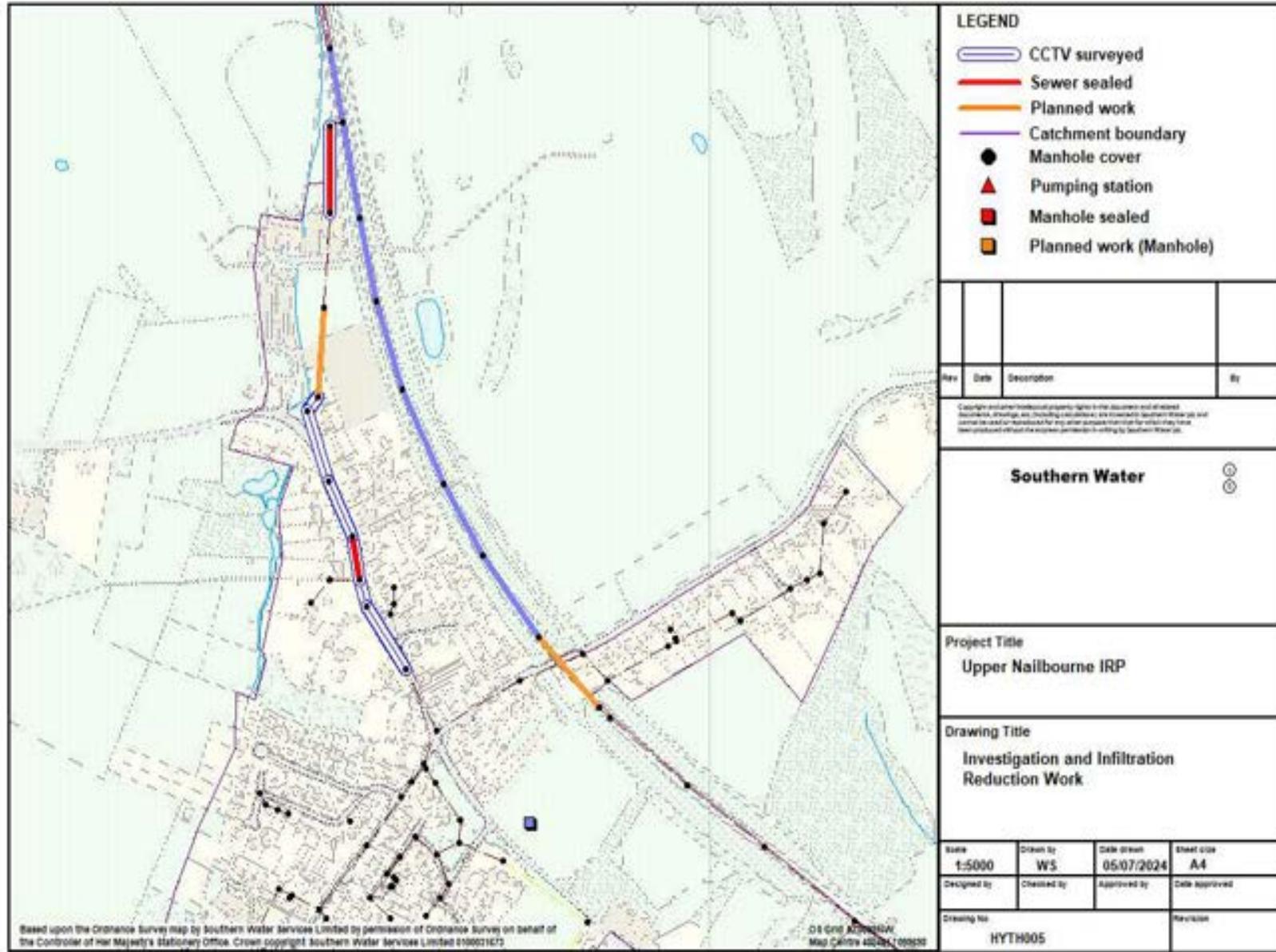


Note – sewers shown as surveyed by cctv or electroscan with no corresponding sealing work have been determined to not require rehabilitation.



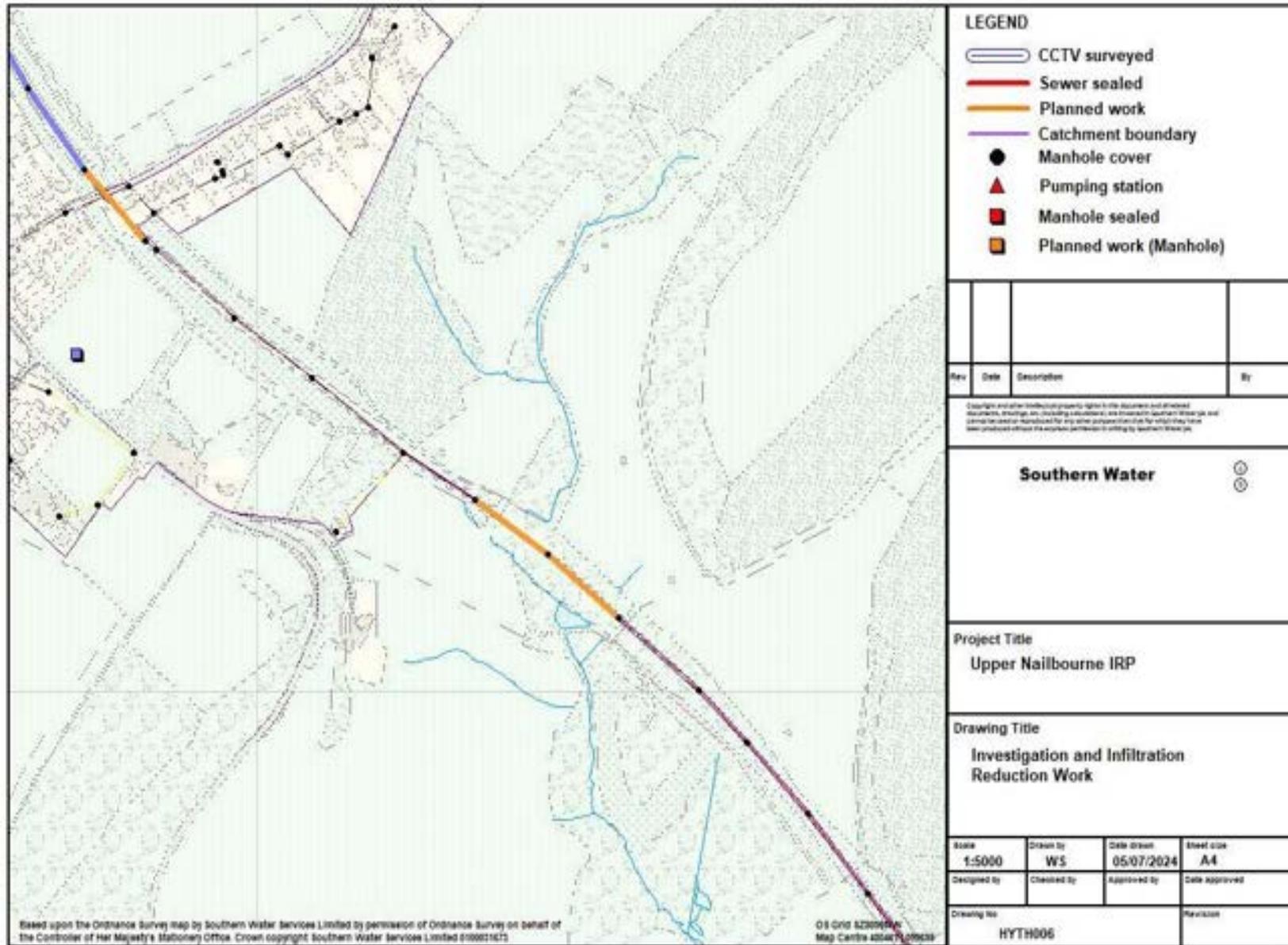
Detailed plan 6

Note – sewers shown as surveyed by cctv or electroscan with no corresponding sealing work have been determined to not require rehabilitation.

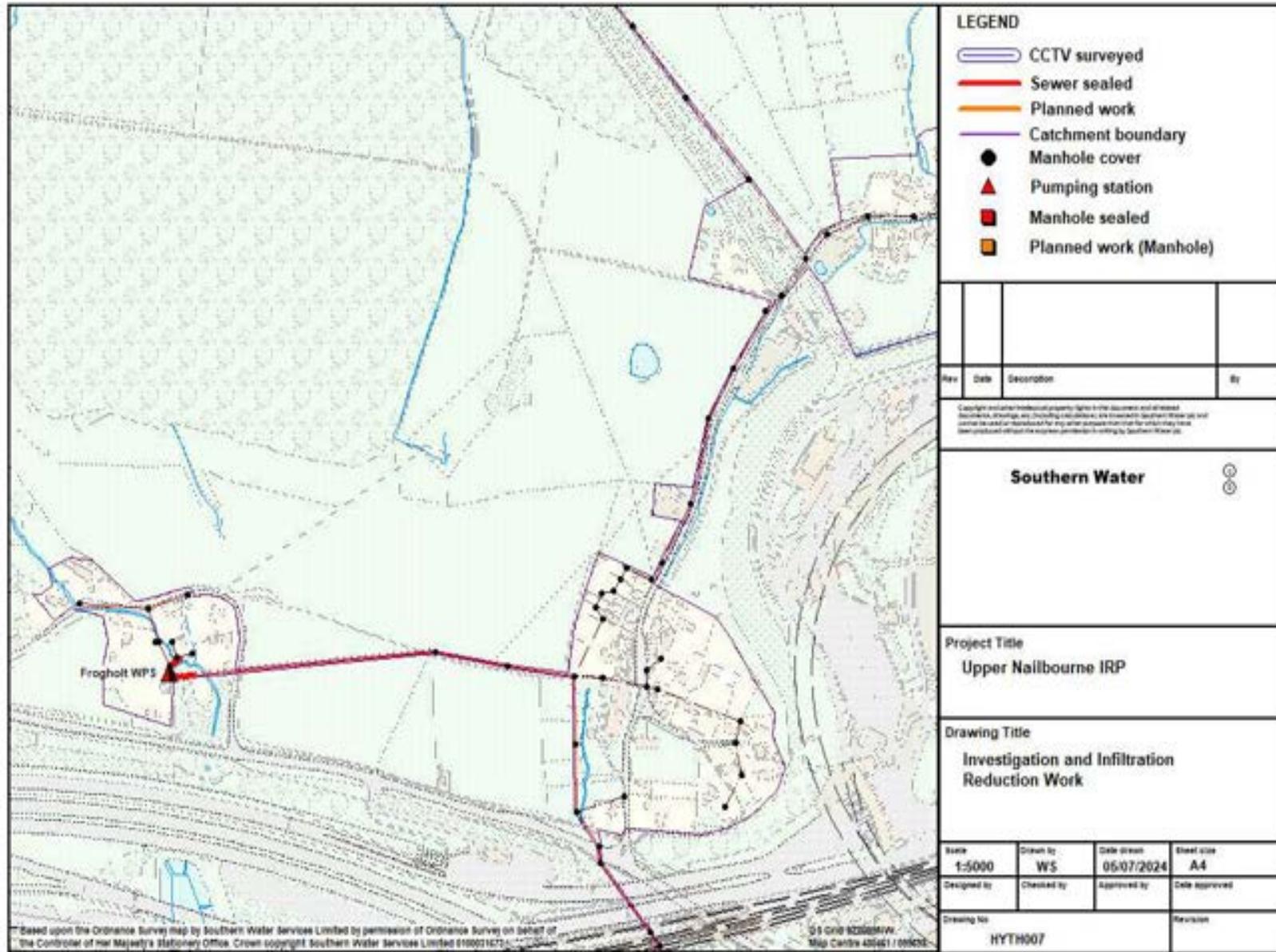


Detailed plan 8

Note – sewers shown as surveyed by cctv or electroscan with no corresponding sealing work have been determined to not require rehabilitation.



Detailed plan 9



Note – sewers shown as surveyed by cctv or electroscan with no corresponding sealing work have been determined to not require rehabilitation.

